M2024.003.00 Exhibit A

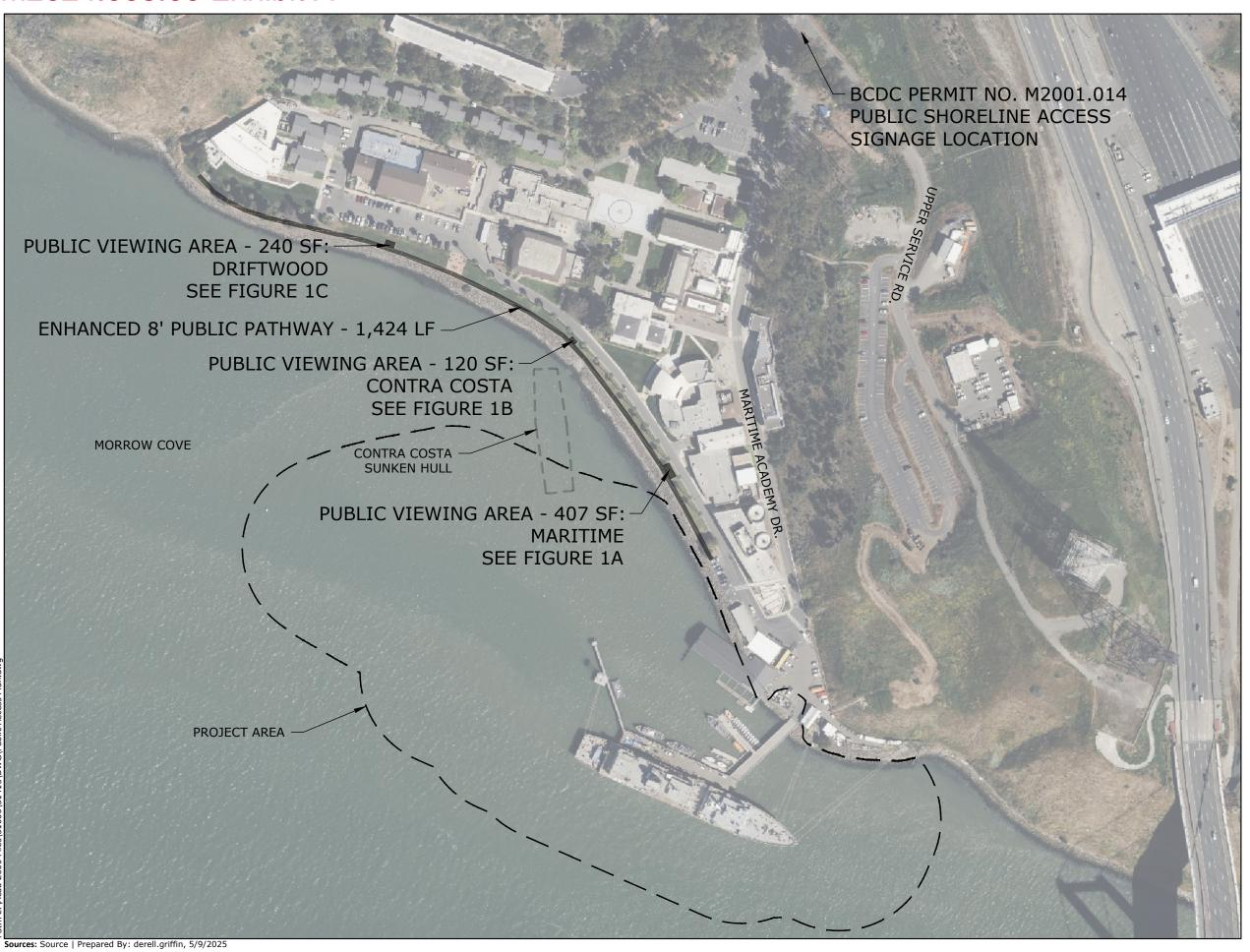


Figure 1.

PUBLIC ACCESS EXHIBITS

OVERALL SITE PLAN

PUBLIC VIEWING AREA

VALLEJO, CA




Figure 1A.

CAL MARITIME PUBLIC VIEWING AREA -MARITIME



PUBLIC VIEWING AND OUTDOOR LIVING AREA EMPHASIZING MARITIME HISTORY AND CULTURE. INCLUDING ONE INTERPRETATIVE EXHIBIT, TWO MOVABLE TABLES AND ACCOMPANYING SEATING BORDERED BY BAY-FRIENDLY PLANTINGS.



Figure 1B.

CAL MARITIME PUBLIC VIEWING AREA -CONTRA COSTA




PUBLIC VIEWING AND OUTDOOR LIVING AREA EMPHASIZING HISTORY OF THE SHORELINE/CARQUINEZ STRAIT. INCLUDING ONE INTERPRETATIVE EXHIBIT AND MOVEABLE OUTDOOR SEATING FOR FOUR PEOPLE BORDERED BY BAY-FRIENDLY PLANTINGS.



Figure 1C.

CAL MARITIME PUBLIC VIEWING AREA -DRIFTWOOD



PUBLIC VIEWING AND OUTDOOR LIVING AREA EMPHASIZING BAY ECOLOGY. INCLUDING ONE INTERPRETATIVE EXHIBIT, TWO MOVABLE TABLES AND ACCOMPANYING SEATING BORDERED BY BAY-FRIENDLY PLANTINGS.

